

End Time Issue Ministries

Dr James A Robertson PrEng

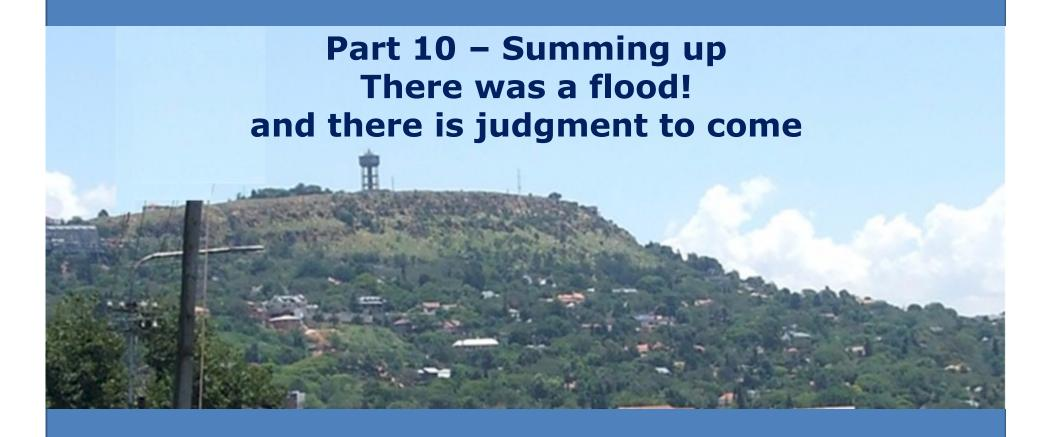
Part 10 – Summing up There was a flood! and there is judgment to come



End Time Issue Ministries

Dr James A Robertson PrEng

Part 10 – Summing up There was a flood! and there is judgment to come




End Time Issue Ministries

Dr James A Robertson PrEng

Summing up – The Introduction

Contact me on <u>James@ETIMin.org</u>
Or phone ++27-(0)83-251-6644 or fax ++27-(0)86-540-0178





Northcliff A landmark for judgment



- Was the topography we see today formed over millions of years?
- Or was it the result of a sudden catastrophic event?
- How do we explain the mountains and the valleys?



Engineers design bridges NOT to fall down





A reality check Historical theory





Credentials Academic and Engineering




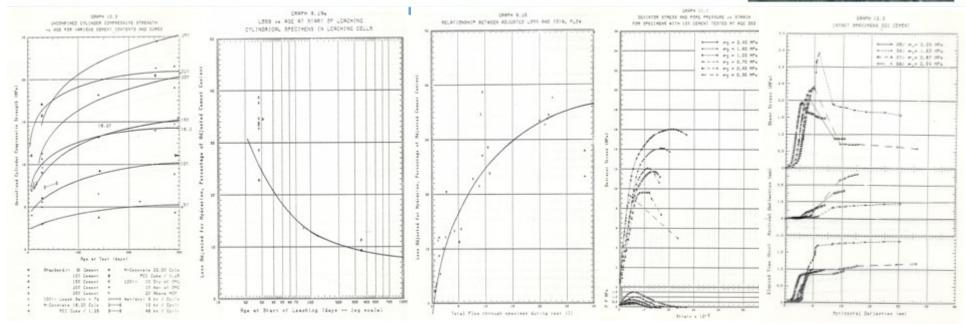


- ➤ End High School 1971 Grade 12 -- distinctions in Maths, Science and Biology
- Top Biology student in South Africa National Youth Science Week -- 1971
- BSc Engineering (Civil) Cum Laude -- 1976
- Doctor of Philosophy Civil Engineering -- 1985
- Anglo Alpha award for the Promotion of Concrete for PhD
- 2000 Outstanding Intellectuals
- Great Minds of the 21st Century
- Who's Who in the World five times
- Other accolades



PhD research Most physical characteristics are non-linear







"Extrapolation should be avoided" A fundamental engineering principle





extrapolation should be avoided

Search

About 6,180,000 results (0.33 seconds)

Advanced search





7 results stored on your computer - Hide - About



Extrapolation should be a..

The web

Pages from South Africa

Standard view

Page previews

More search tools

Extrapolation and Curve-Fitting of Calibration Data for ...





by DR Keyser - 2010

Doing so with merely empirical interpolation formulas, on the other hand, is guite risky and uncertain in general, and such extrapolation should be avoided. ...

link.aip.org/link/?JETPEZ/132/024501/1 - Similar

Should Evidence-Based Proof of Drug Efficacy Be Extrapolated to a ... 🔀



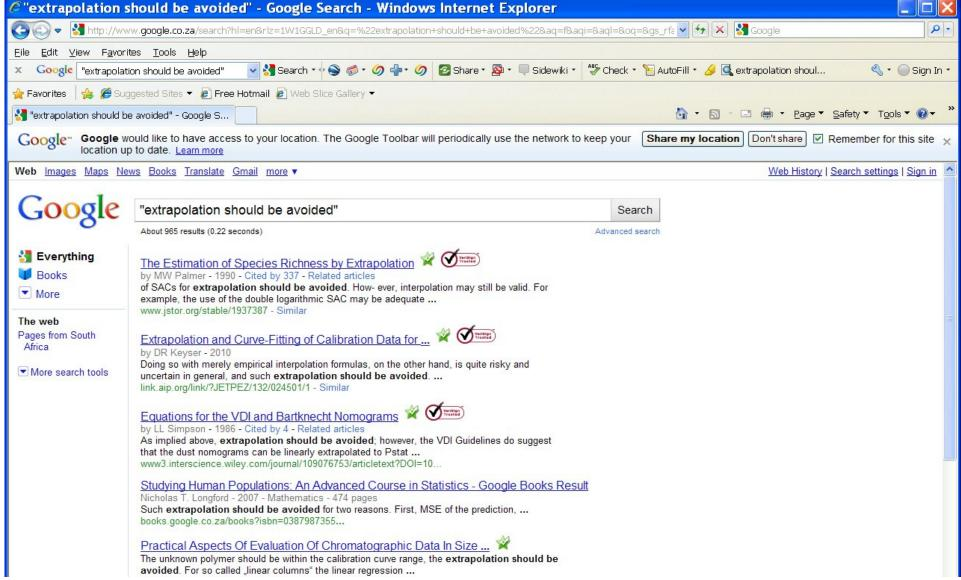
by CD Furberg - 2003 - Cited by 20 - Related articles

In general, extrapolation of mortality/morbidity benefits from a proven drug to an unproven drug should be avoided. The FDA-approved indications offer ...

circ.ahajournals.org/cgi/content/full/circulationaha;108/21/2608

"Extrapolation should be avoided" A fundamental engineering principle





"Extrapolation should be avoided" A fundamental engineering principle



- Only limited increments outside known ranges
- Fundamental principle of engineering analysis and design
- Google search for words 'extrapolation should be avoided' 6,180,000 pages with the words on the same page
- > 965 pages with the exact phrase "extrapolation should be avoided"
- Any theory that relies on extrapolation MUST be suspect
- All theories relating to the origin of the earth, the age of the earth, the age of geological formations, etc are THEORIES
- Examine such theories critically and do NOT suspend your intellect

Extrapolation over millions or billions of years is invalid

Like an ant on a railway track claiming to know where the train has come from and how long it took and the route it followed

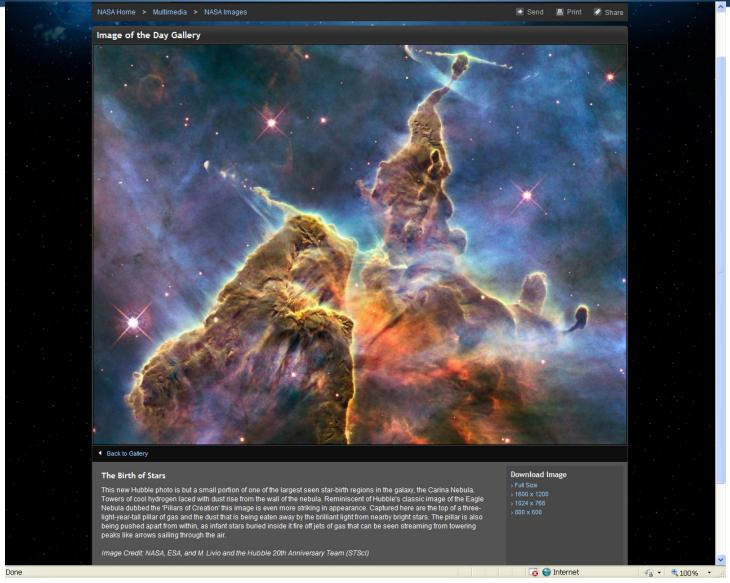






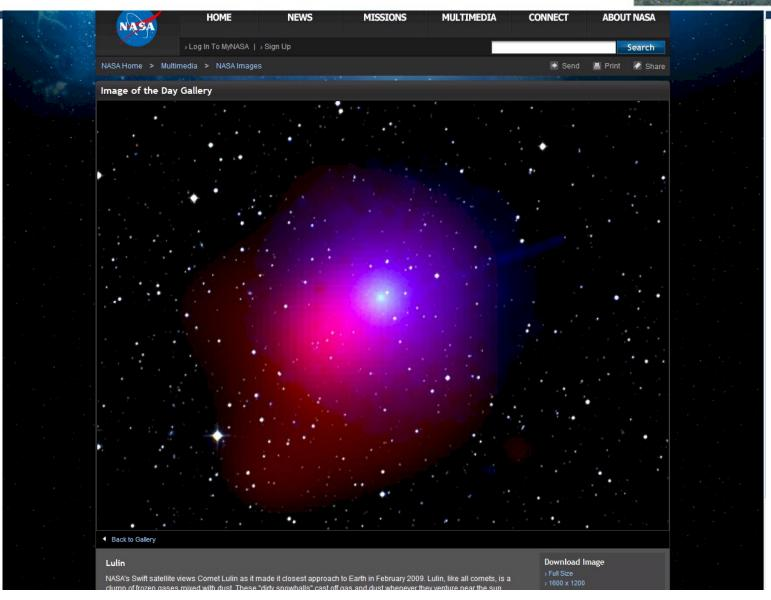
We live in an unstable Universe Birth of Stars three light year high pillar of gas





Comet Lulin "dirty snowball" 160 times further than the moon (ie close!)





What if ... ? A massive ice block hit the earth?






Catastrophic and dramatic change is fast NOT gradual





South African Gold Mines





Hard metamorphosed rock




Northcliff – vitrified (ceramic) Quartzite – intense heat and pressure

Gold mine- vitrified (ceramic) Quartzite - intense heat and pressure



Great depth and extent Stratigraphic column





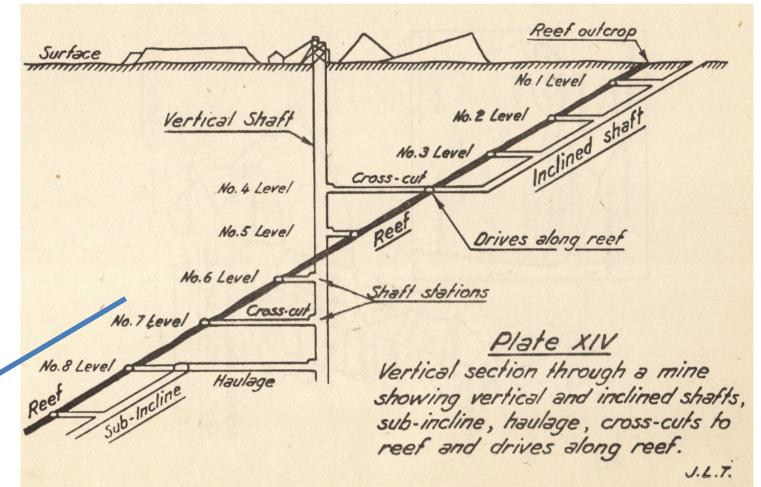
- Stratigraphic column over 2,000m vertical depth = 7.4 x Hillbrow Tower
- ▶ i.e. The body of water in which this material was deposited was able to receive the discharge of two (2) kilometers vertical depth of sediment
- And there had to be a source of material for two kilometers of deposition
- And the deepest mines are close to four (4) kilometers deep, that is over two (2) kilometers BELOW current SEA LEVEL

Dipping at about 30 degrees



Horizontally deposited under water but now dipping about thirty degrees

How did this Happen?





Highly complex geology





Highly faulted



➤ Top cut off level ➤ THE WITWATERSRAND SUPERGROUP Horizontal deposits on to NORTH HTUC В KAROO SUPERGROUP Pretoria Group TRANSVAAL SUPERGROUP Chuniespoort Group VENTERSDORP SUPERGROUP Line of section 30 km Central Rand Kimberley Reef Group WITWATERSRAND SUPERGROUP West Rand Group Evander Goldfield Fault

g. 20 North-south section across the Evander Basin (modified after E.B. Tweedie, 1986).

Sedimentary (water laid) rocks





Throughout South Africa Table Mountain - Cape Town





Throughout South Africa Fish River Canyon Namibia





All over the World Niagara Falls - USA - Canada





All over the World Grand Canyon -- USA





Massive wave action can move huge volumes of material very rapidly







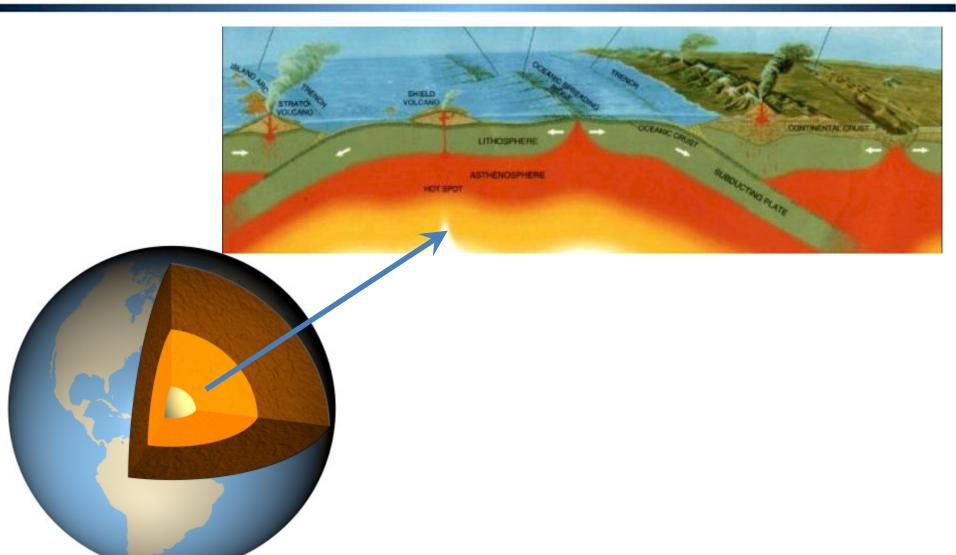
Halfway House Granite Dome





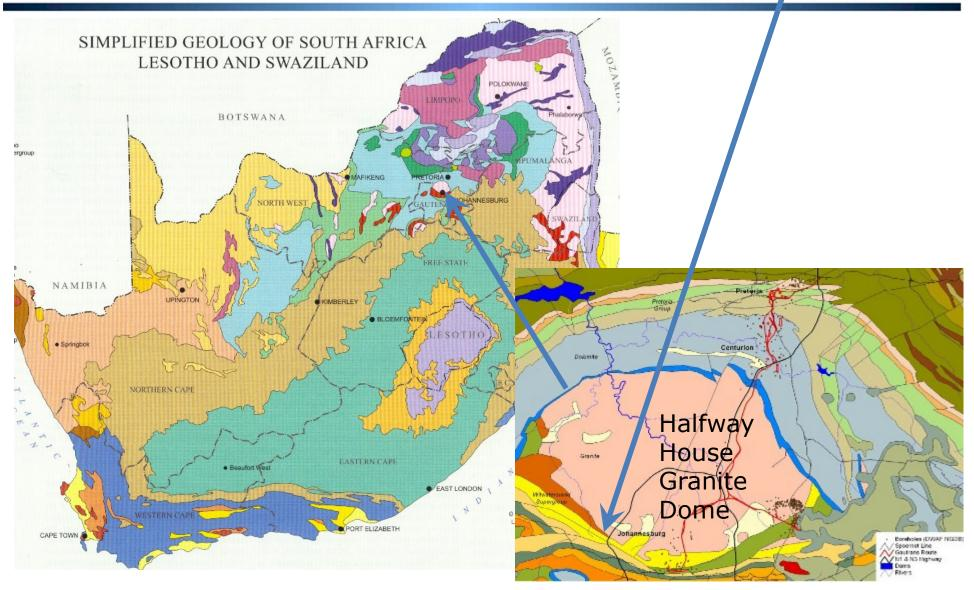
The earth has a molten rock core





What is a dome? A massive granite intrusion






What is a dome? Upthrust of molten rock through a weak zone in the earth's crust



- Forces up horizontally bedded rocks in an arch over the intrusion
- Bakes them as in a furnace and converts to semi-vitreous (ceramic)
 quartzite, etc extremely hard rock



A thin crust



- > Implies a thin crust at the time
- > Cooling and solidifying from the outside inwards



Quartzite – evidence of intense heat





The rock was NOT rock at the time soft, newly deposited sand and mud would CONFORM to the intrusion





African Erosion Surface





The African Erosion Surface A massive flat plane



Memoir 201



THE AFRICAN EROSION SURFACE: A Continental-Scale Synthesis of Geomorphology, Tectonics, and Environmental Change over the Past 180 Million Years by Kevin Burke and Yanni Gunnell

Panorama North from Northcliff



West North East



- Almost exactly uniform and level horizon
- Same panorama characteristics all over the Witwatersrand, Gauteng and beyond

Panorama from Grand Central Airport Control Tower



South West North East South

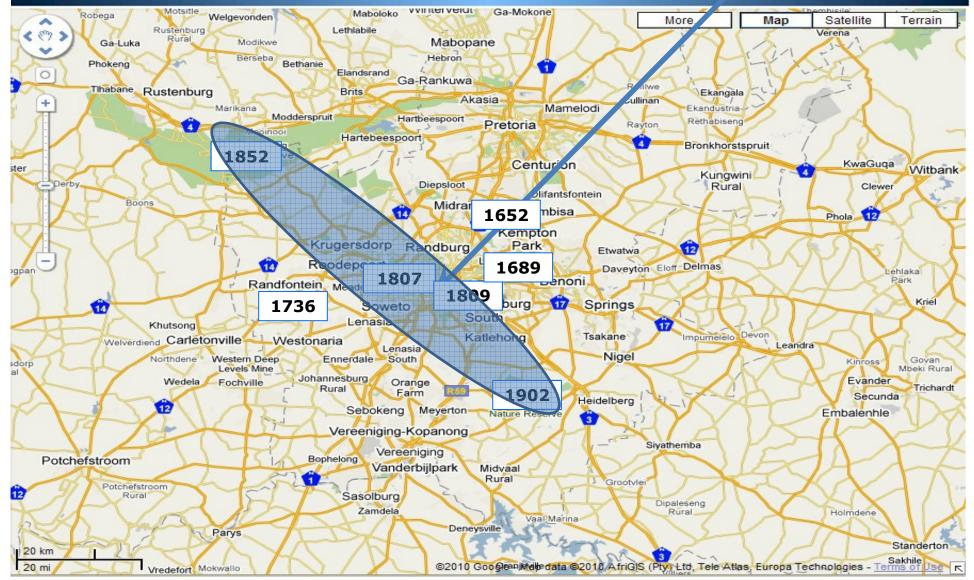


- Image shows curvature of the earth
- No high points above the uniform level line on the horizon



Spot heights on maps High point variation of 100 m (5%) over 100 km - a feat of engineering





The art of plane and level





- Our manmade world is precise
- > Level and plum all over
- Buildings
- Cakes (sometimes)
- > Furniture
- Requires specialist tools and machines



Long span relative to the size of the bumps to be removed

So how did the African Erosion Surface get to be so level? Tsunami?





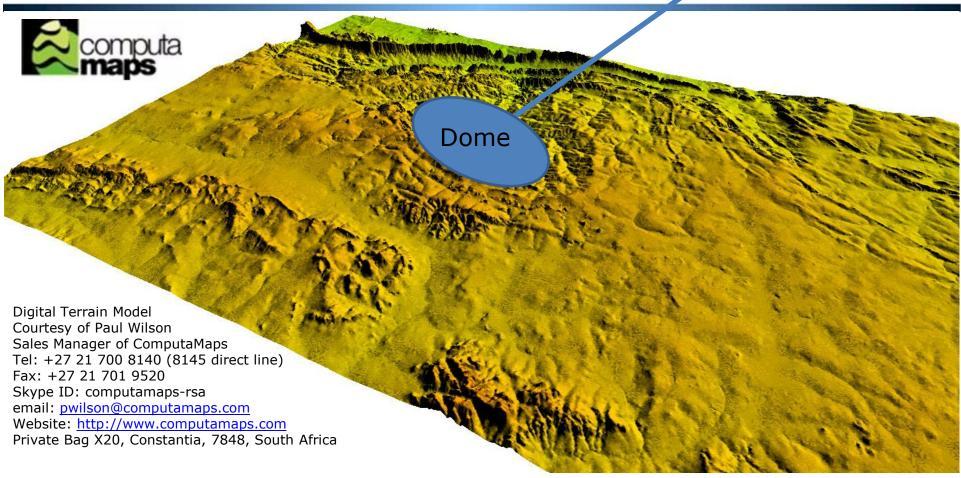
Incised Valleys





What the remaining surface of the dome actually evidences





Notice how the ground has been removed between the high points

Little streams with flat valleys



> The streams could never erode valleys like these, the erosive capacity is far too low, even in flood




Gentle rain does NOTHING it is all about high velocity water






High velocity water erodes rapidly and continues eroding until there is nothing left to erode



Plucked cliff faces








> Rocks have been plucked out of sheer cliff faces


Plucked hill tops





Where has all the rock gone?





- River flow
- All this distance
- All through this one gorge



Erosion of valleys



- Limited bedload = narrow valley
- ➤ Large bedload = wide flat valley







A huge problem to explain



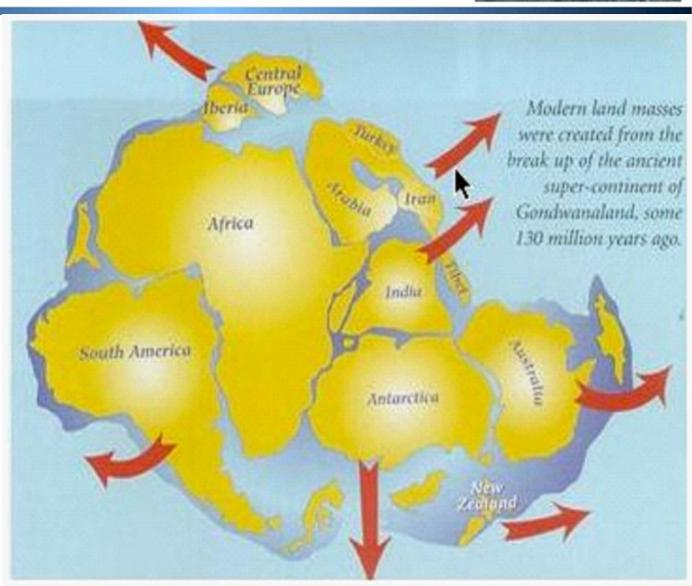
- The rock was not removed by ice
- > It did not evaporate
- > It did not dissolve
- It can only have been eroded by massive water suction resulting from high velocity
- Coupled with boiling water?
- How could this happen?



Continental separation



- The continents fit together
- Conventional theory says this took place gradually over millions of years
- What if it happened rapidly like all the other events discussed in this presentation?



Continental separation Hypothesis for splitting / cracking



Coefficient of thermal expansion:

$$\frac{\Delta \mathbf{L}}{\mathbf{L}} = \alpha [\Delta \mathbf{T}]$$

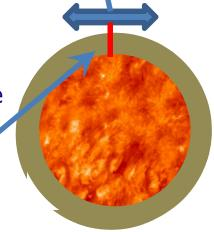
 $\Delta L = Change in Length$

 ΔT = Change in Temperature

 α = Coefficient of Thermal Expansion (CTE)



- Granite 6.5 micrometers per meter at 20 degrees Centigrade
- ➤ Melting point of Granite = 1,700 degrees Centigrade
- Cooling from molten to zero degrees would shrink the circumference of the earth by approximately 427 km
- BUT the core would NOT shrink
- Massive tension and splitting of the crust would result



Continental separation and water drainage



- As continents separate massive gorges form
- Water rushes off the continents
- Massive erosion beyond anything we can visualize occurs



Continental separation and water drainage



- As continents separate massive gorges form
- Water rushes off the continents
- Massive erosion beyond anything we can visualize occurs

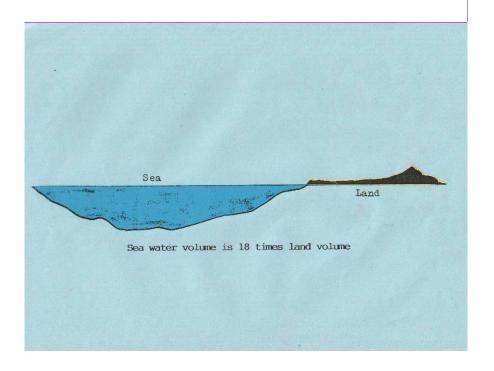




Ocean trenches Another source of drainage



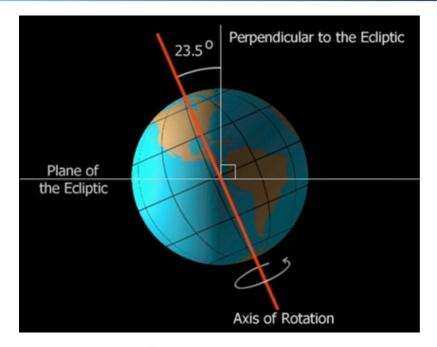
- The Mariana Trench is 11,000 m deep
- Seemingly concurrently with continental separation trenches were also formed further draining water off the continents
- The volume of the seas is MUCH greater than the volume of the continents
- Easy to postulate rapid and dramatic drainage

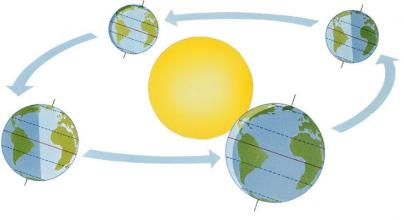


Continental separation Hypothesis for displacement Fly-by of large space object




- Theories that earth's axis was once vertical
- That orbit of sun was not elliptical
- That a year was exactly 360 days
- A large comet or other space object that exerted massive gravitational pull on the earth could pull the earth out of a circular orbit around the sun
- AND cause the earth to tilt on its axis, one theory says close to 30 degrees originally
- ➤ WHY NOT?





The age of all this?





The dilemma of the "God's Word" phenomenon



The Bible is the word of God and without error
The Bible says there was a flood
I believe the Bible
So that settles it!

THERE WAS A FLOOD!



- ▶ But nowhere in the book (Greek biblios = book) does the bible claim to be without error or to be "the Word of God"
- It IS a book containing a collection of historical records

The dilemma of the "my teacher told me" phenomenon



Professor ... told me
There was NO flood
This planet came into existence 4.55
billion years ago plus or minus 1%
Everything happened gradually

There is nothing to discuss



- But we have no way of knowing what happened millions of years ago
- It is pure speculation
- We must look at current practical facts

The problem of clean sharp corners




> All over the world we find clean rocks with sharp corners

Over millions or billions of years these corners would be weathered and rounded by thermal stressing and covered with

moss and lichen

Millions of years is improbable

Are there other indicators of age?



Noah's Ship (Ark) found (about 2345BC)



➤ Genesis 7:11-12 "In the six hundredth year of Noah's life, in the second month, the seventeenth day of the month, on that day all the fountains of the great deep were broken up, and the windows of heaven were opened. And the rain was on the earth forty days and forty nights."

NKJV



➤ Genesis 8:3-4 "And the waters receded continually from the earth. At the end of the hundred and fifty days the waters decreased. Then the ark rested in the seventh month, the seventeenth day of the month, on the mountains of Ararat." NKJV


Remains of a huge wooden vessel submerged in a volcanic mudflow found in the mountains of Ararat in Turkey


Size agrees with Genesis 6:15 length 150 meters, width 25 meters and height 15 meters

Noah's Ship (Ark) found (about 2345BC)



- Computer model of the Ark
- Physical model of the Ark
- > Also found:
 - Drogue stones
 - Noah's house and grave
 - Noah was about six (6) meters tall





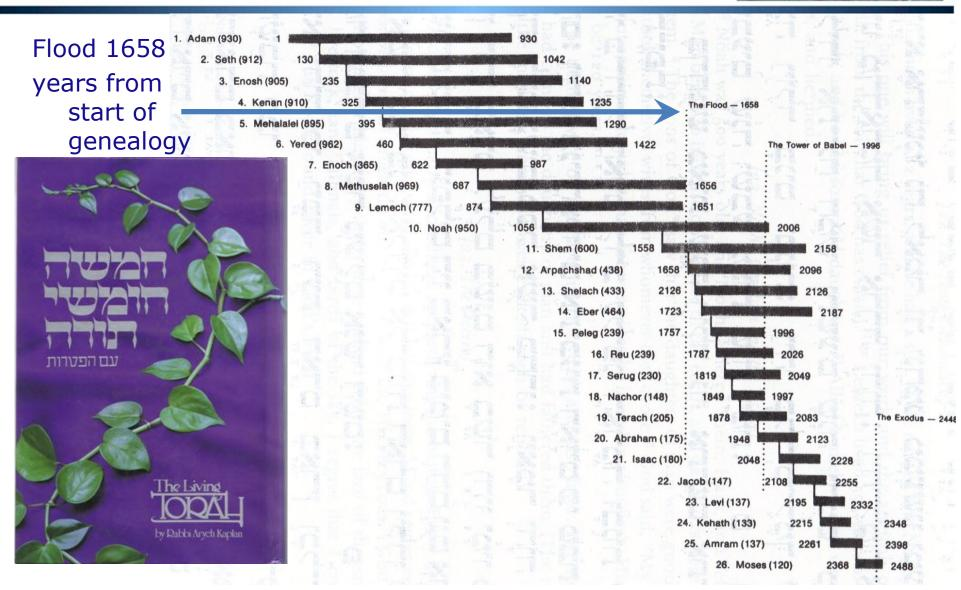
Genesis is a broadly reliable historical text - Noah's Ship (Ark = Container) found (about 2345BC)





Detailed genealogies

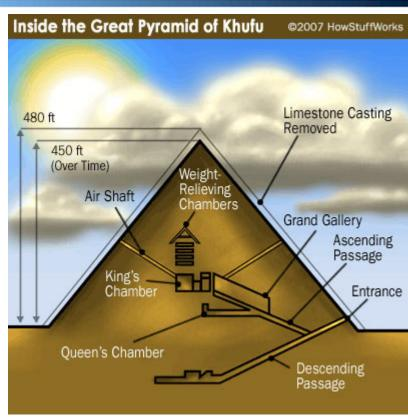




Egyptian time lines revisited



- Egyptian time lines support a flood date of about 2345BC
- Like many other advanced civilizations Egypt (Mitzraim) sprang up rapidly after the flood immediately with advanced technology
- Once certain wrong assumptions with regard to the Egyptian dynasties are resolved Egyptian timelines correlate
- Likewise other advanced civilizations around the world – Babylon, Matchu Pitchu, etc, etc, etc



It is doubtful whether we have the technology to build the Great Pyramid today!

Another complication Global nuclear war about 4,000 years ago?



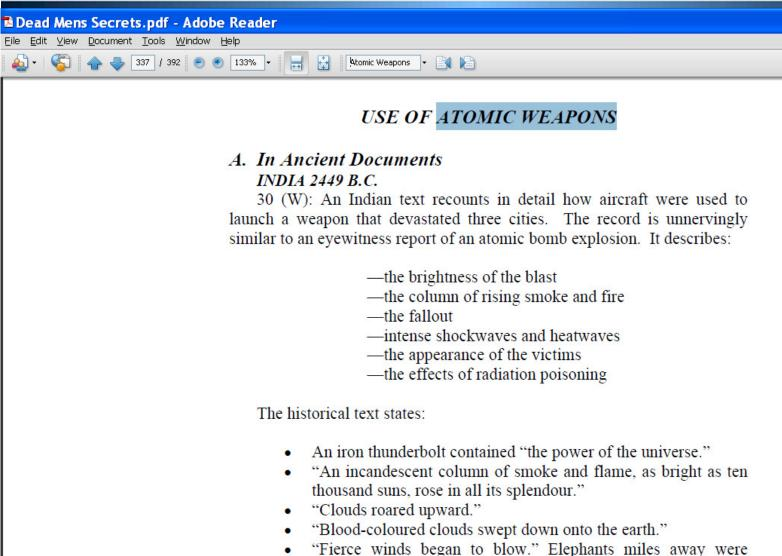
- Remains of highly radioactive cities
- Similar destruction to Hiroshima
- Indications of nuclear bombs
- Indications of nuclear war
- Suggestions that Australopithecus are human beings deformed by exposure to nuclear radiation
- Throws all theories of steady state nuclear decay into further disarray





Another complication Global nuclear war about 4,000 years ago?





knocked off their feet.



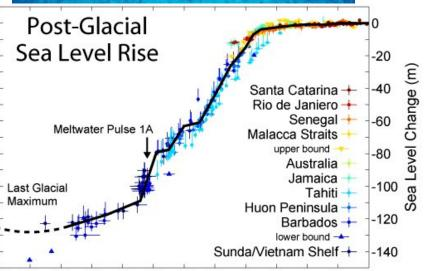


Total destruction of the surface of the earth less than 4,500 years ago disrupts many other theories



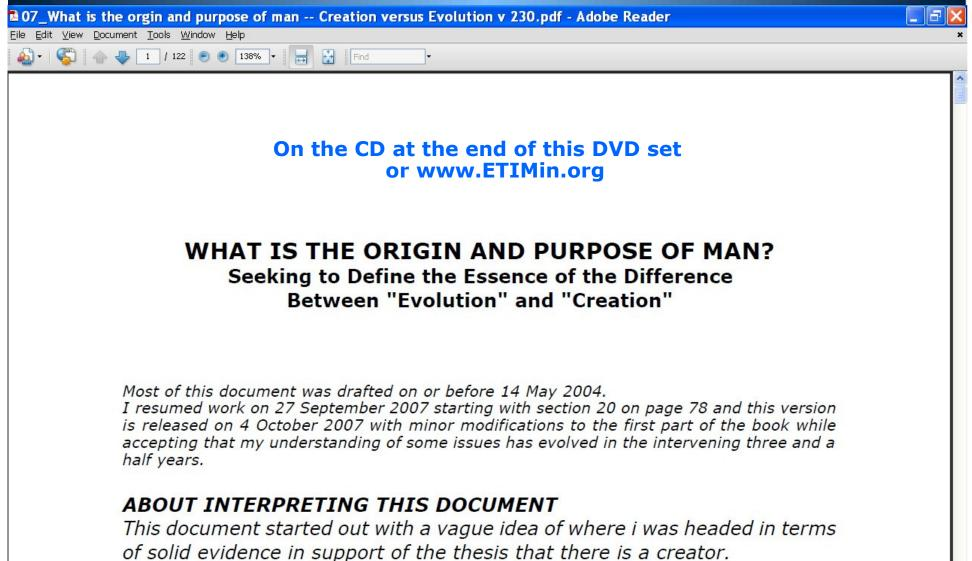
- Global warming is a result of the earth continuing to dry out as water drains from the continents
- So is the rising of sea levels cities have been submerged
- Races can all trace their origin back to Noah and his family – all differences are a consequence of degradation (negative evolution)
- Evolution over millions of years is invalid
- Dinosaurs lived recently, the Loch Ness Monster was probably real





What is the Origin and Purpose of Man? "Evolution" and "Creation"





Sign's of Judgment





The ship ("Ark") of Noah – found Solid evidence of judgment



➢ Genesis 6:5-8 "Then Yah the eternally self existing {the LORD} saw that the wickedness of man was great in the earth, and that every intent of the thoughts of his heart was only evil continually. And Yah the eternally self existing {the LORD} was sorry that He had made man on the earth, and He was grieved in His heart. So Yah the eternally self existing {the LORD} said, "I will destroy man whom I have created from the face of the earth, both man and beast, creeping thing and birds of the air, for I am sorry that I have made them." But Noah found grace in

the eyes of Yah the eternally self existing {the LORD}. " NKJV



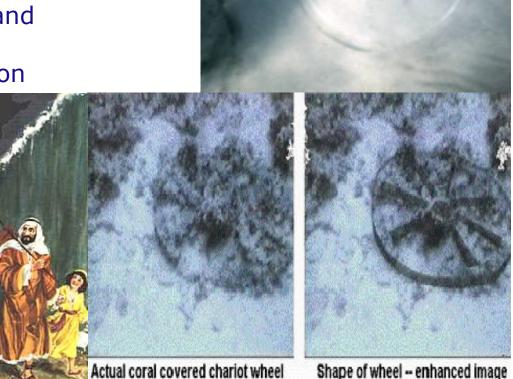


Drowning of an army in the Red Sea (about 1555BC) -- Exodus



- Crossing site has been found
- Where Exodus says it will be found


Remains of Chariots, horse and human skeletons and other artefacts found at this location



Soddom and Gomorrah turned to ash by brimstone (burning sulphur) -- Genesis



- Brimstone burning sulphur from the sky
- ▶ Genesis 19:23-24 "The sun had risen upon the earth when Lot entered Zoar. Then Yah the eternally self existing {the LORD} rained brimstone and fire on Sodom and Gomorrah, from Yah the eternally self existing {the LORD} out of the heavens." NKJV
- Reduced to ash in exact location reported by Genesis



Soddom and Gomorrah turned to ash by brimstone



- Actual photo on left
- Artists reconstruction on right (Jim Pinkoski)







Split rock at Horeb and fire burned mountain (about 1555BC) -- Exodus



- Split rock at Horeb with erosion channels as per Exodus 17:5-7
- ➤ Fire blackened mountain as per Exodus 19:16-20






Ten laws spoken by the Almighty on the mountain



Exodus 20:1-6 "And the Almighty {God} spoke all these words, saying:

- 1. "I am Yah the eternally self existing {the LORD} your Mighty One {God}, who brought you out of the land of Egypt, out of the house of bondage. You shall have no other mighty ones {gods} before Me.
- 2. "You shall not make for yourself a carved image -- any likeness of anything that is in heaven above, or that is in the earth beneath, or that is in the water under the earth; you shall not bow down to them nor serve them." NKJV



Ark (container) of the Covenant Hidden about 597 BC



- > Ark of the covenant
- Container of the terms of the covenant
- The ten laws (commandments)
- The basis of judgment
- Break the covenant you DIE
- ▶ But, it went missing about 587 BC at the time of the exile from Jerusalem to Babylon





Ark of the Covenant found in 1982 AD by Ron Wyatt Evidence of coming judgment




- Hidden in an excavated cave
- Outside the walls of Jerusalem
- Under a hill called "skull hill" because it looks like a skull Matthew 27:33, Mark 15:22 and John 19:17
- Six meters under an execution {crucifixion} site that bears close resemblance to that described in the books of Matthew, Mark, Luke and John
- With an earthquake crack (Matthew 27:54) that cuts through the middle stake {cross} hole
- And blood with only the female chromosome has flowed down the crack onto the Mercy Seat of the Ark









Ark (container) of the Covenant Found about 1982 AD by Ron Wyatt evidence of coming judgment



- Close correlation with the four historical accounts that deal with the death of a prophet commonly known as Jesus Christ
- Actual name Yahooshua meaning "Yah (the Almighty) is salvation"
- Christ meaning "anointed with the Spirit of Yah"
- Anointing refers to the presence of the Spirit of Yah on a human being metaphorically compared with smearing with oil
- Died on a stake (tree trunk) NOT a cross (the cross is a demonic sign = Ankh = pornographic symbol)

Ark (container) of the Covenant Found about 1982 AD by Ron Wyatt Evidence of coming judgment




- It had to be this way
- Blood on the Mercy Seat of the Ark is necessary for any offering {sacrifice} for atonement to have validity (Leviticus 16)
- Necessary for a new Covenant
- Necessary for a new way of responding to the threat of coming judgment
- Videos (DVD), books and other material available from <u>admin@ETIMin.org</u> <u>graysales@bigpond.com</u> and other sources









Signs of Judgement



- Flood and the ship of Noah
- Fire blackened mountain
- Execution {Crucifixion} site with earthquake crack
- > Ark of the Covenant with blood on the Mercy Seat
- > Tablets of stone with Ten Laws (Commandments) engraved
- > A basis for careful introspection and self examination





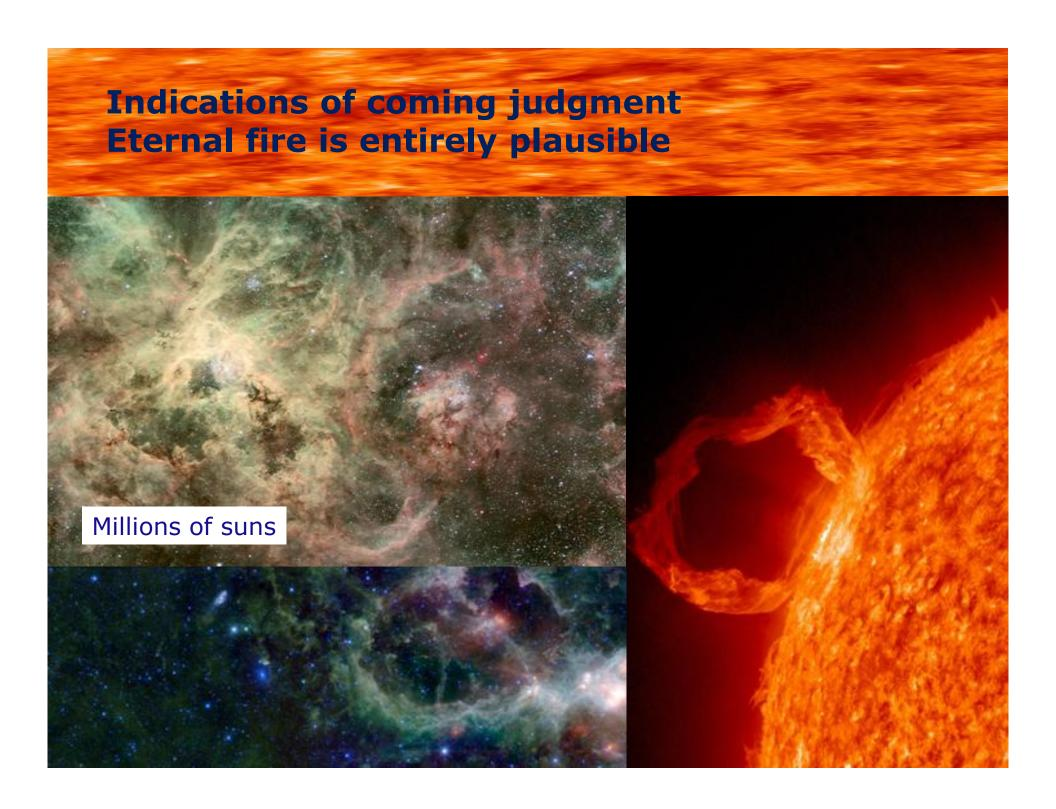


Indications of coming judgment

Revelation 20:11-15 "Then I saw a great white throne and Him who sat on it, from whose face the earth and the heaven fled away. And there was found no place for them. And I saw the dead, small and great, standing before the Almighty {God}, and books were opened. And another book was opened, which is the Book of Life. And the dead were **judged** according to their works, by the things which were written in the books. The sea gave up the dead who were in it, and Death and Hades delivered up the dead who were in them. And they were **judged**, each one according to his works. Then Death and Hades were cast into the lake of fire. This is the second death. And anyone not found written in the Book of Life was cast into the lake of fire." NKJV

Revelation 21:5-8 "And He said to me," It is done! I am the Alpha and the Omega, the Beginning and the End. I will give of the fountain of the water of life freely to him who thirsts. He who overcomes shall inherit all things, and I will be his Mighty One {God} and he shall be My son. But the cowardly, unbelieving, abominable, murderers, sexually immoral, sorcerers, idolaters, and all liars shall have their part in the lake which burns with fire and brimstone, which is the second death."

NKJV



There are ALSO alleged to be great rewards



- Revelation 21:6-7 "He who overcomes **shall inherit all things**, and I will be his Mighty One {God} and he shall be my son."
- Revelation 2:7 "To him who overcomes I will give to eat from the tree of life, which is in the midst of the Paradise of Yah {God}."
- Revelation 2:11 "He who overcomes shall not be hurt by the second death.""
- Revelation 2:26 "And he who overcomes, and keeps My works until the end, to him I will give power over the nations"
- Revelation 3:5 "He who overcomes shall be clothed in white garments, and I will not blot out his name from the Book of Life"
- Revelation 3:21 "To him who overcomes I will grant to sit with Me on My throne," NKJV

Where will YOU spend eternity?

On the CD with this DVD set or www.ETIMin.org



/here Will YOU Spend Eternity v 49.pdf - Adobe Reader	
<u>V</u> iew <u>D</u> ocument <u>T</u> ools <u>W</u> indow <u>H</u> elp	

WHERE WILL YOU SPEND ETERNITY?

(WHAT IS REQUIRED IN ORDER TO QUALIFY TO SIT ON A HIGH THRONE FOR ETERNITY?)

1 A CRITICAL QUESTION

The most important question facing every human being today, as in every generation, is:

"Where will i spend eternity?"

This is a question that very few people are considering in earnest.

Revelation 3:21 "To him that overcometh will I grant to sit with me in my

Where will YOU spend eternity?


On the CD with this DVD set or www.ETI-Ministries.org



- In depth analysis of the book relating to coming judgement
- The basis of judgment
- ➤ The continuum from the deepest part of the lake of fire to the highest thrones in heaven
- The guidelines that are given as to how to be favourably rated on the Day of Judgment
- Vital reading if you have in any way been constructively challenged by this presentation to seek a close walk with the Almighty Creator
- I regard this document as the most important item I have ever written and I have written thousands of documents

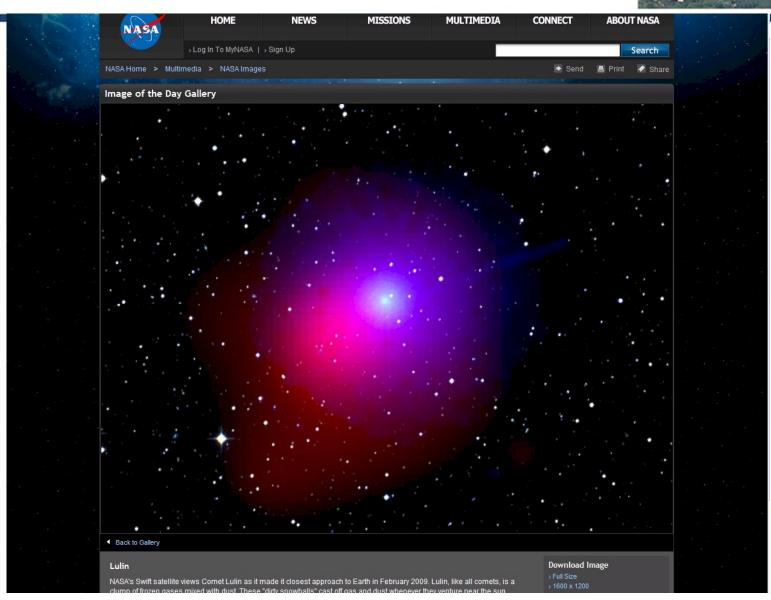
Where did the water come from and where did it go?





Dirty snowball in space





The source of water A massive ice block striking the earth



> An ice object from space or ice objects

Strike the earth and either melt as they pass through the atmosphere

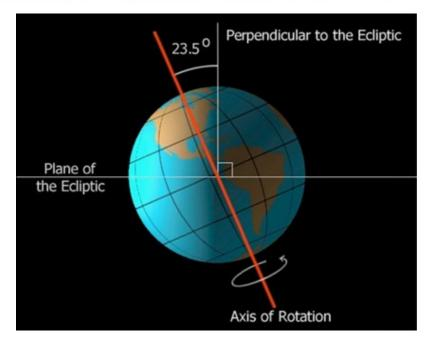
Or hit the surface and disintegrate and melt on impact

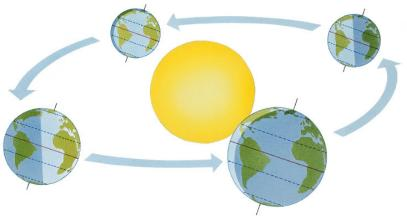


Gravitation force and / or impact disrupts the earth's orbit and rotation



- Magnitude of the object large enough to disrupt the orbit of the earth around the sun
- Tilt the earth on its axis
- Trigger massive surface disruption as in molten rock bursting to the surface, volcanoes
- Crust breaks up, continents separate
- Earth expands
- Massive drainage of surface water





Wrapping up -- my conclusions





An internally unstable planet? or an external astronomical event?



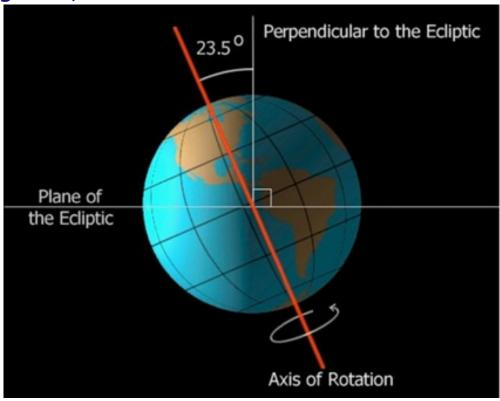
- > Is the planet inherently internally unstable?
- Or is the planet stable except when impacted by external forces?
- Was there an impact or near miss by a comet or other astronomical object?
- > Is our Universe stable, or unstable?



Unplanned & unmanaged evolution? or an intelligent creator




- Do we exist in an environment of unplanned, unmanaged progressive self inventing 'evolution'?
- Or do we exist in a context of an environment that is subject to a higher creative agency, an engineer, a creator?



Business as usual forever? or a Day of Judgment with rewards? And penalties?



- Will we live the rest of our lives as we please with no consequences?
- Or is there a Day of Judgment where we will all be called to account for the way we have lived our lives?
- Is there a penalty for failure, a lake of fire (brimstone)?
- Are there thrones in a place of great beauty which are a reward for faithful service to the Creator?
- Are there places in-between does it matter how we live?



An engineering conclusion what makes sense to you?



- Please weigh up all I have shown you and all I have said.
- Please do not decide based on a whim or what someone else has said.
- You are an intelligent being, exercise your intellect to understand the issues and make an informed choice.
- Make a rational, practical decision, one that you are willing to defend no matter what, something you can "hang your hat on".




or



Summing up




- Steady state theories cannot explain what we have seen in this video
- Massive external forces HAVE to have been applied
- A massive external source of water seems essential
- There ARE large chunks of ice in space
- An astronomical object or "Ice Comet" seems to explain the situation
- Is there a better theory?
- I do not know one
- What do YOU think?



What do you think?




- Was there a flood?
- Did the flood "just happen"?
- Was there a judgment?
- Will there be another judgment?
- Where will YOU spend eternity?




My considered conclusion




- > There WAS a massive hydraulic and tectonic event
- > It was triggered by an externally generated instability
- It took place relatively recently
- > There IS a Creator
- There is looming judgment, possibly within a thousand years or much sooner
- > The Ten Commandments will form the basis of judgment
- We each have a choice which ranges from eternal hellfire to a high throne for eternity





What do YOU choose today?





End notes and acknowledgements





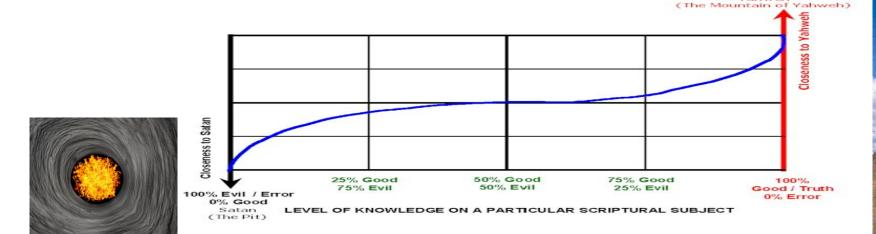
End notes: Some important information



- ➤ In the end notes (section 11) you will find a variety of information that has a bearing on what you might do once you have considered this information.
- ➤ A high level explanation of various religious / spiritual principles that it is important to know about.

Please watch this section as well and read the documents that are contained on the CD that accompanies this DVD


FIGURE 5: THE CONTINUUM BETWEEN GOOD AND EVIL



Acknowledgements




- ▶ Jonathan Grey for his information and material that has played a key role in the development of the insight that gave rise to this presentation and also for material and images supplied
- Ron Wyatt who found Noah's Ship, the real Mount Sinai, the Red Sea crossing site, Sodom and Gomorrah and the Container {Ark} of the Covenant
- My parents Angus and Thelma and my children Alexandra and Struan
- > Fiona, Ingrid and others
- Geraldine for her enthusiasm for this project, her prayers, moral support, use of her camera, etc



Acknowledgements




- David Bristow for supplying images of South African sedimentary rocks
- Paul Wilson of ComputaMaps for the Digital Terrain model
- Robert Gentry for permission to use his material
- iStockPhoto and all the photographers whose images I have used
- NASA for the images that I have used from them
- Diverse websites from which I have gleaned information and images
- Fritz Holscher and Stillpoint Country Haven for the venue for the video shoot
- Video Africa Gerhard, Barend and Ronelle for producing the video



Acknowledgements




- ➤ **Google** for the Internet search results and all the Internet searches
- Google maps for various maps
- ➢ Google earth for various satellite images
- Wikipedia for certain definitions
- Others who I may have overlooked



Contact information




➤ I can be contacted at <u>James@ETI-Ministries.org</u> or <u>James@JAR-A.com</u>



Dedication



- This presentation is dedicated to our Creator, Yah {the LORD} the eternally self existing, who is the reason for our existence and the source of our being and who desires our fellowship with Himself for eternity
- In whom we live and move and have our being
- May Yah the eternally self existing make His face to shine upon you and give you His peace



If you do not act within 48 hours you probably never will – act TODAY! © Write down your top three action points NOW





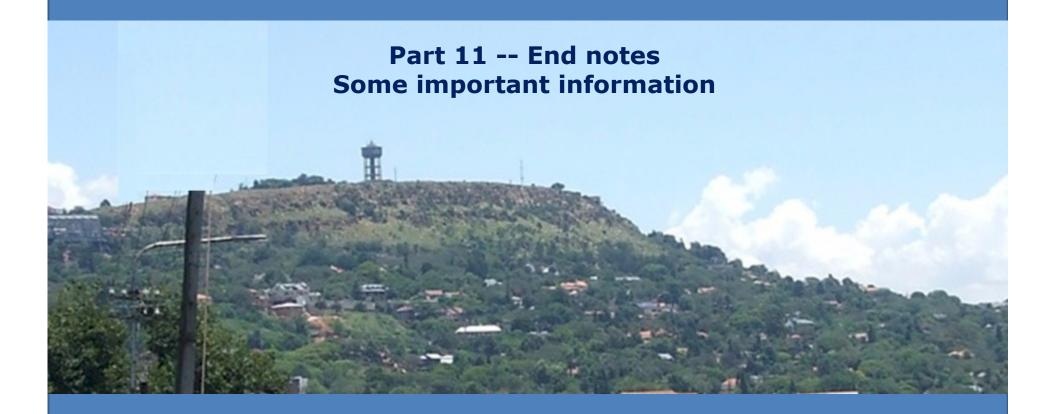
<u>James@ETIMin.org</u>
Telephone: ++27-(0)83-251-6644

Make sure that your theory of geological and topographic formation and your religious beliefs are like a bridge, designed NOT to fail





Turning history on its head Massive evidence of a global flood What does it all mean?



Contact me <u>James@ETI-Ministries.org</u> Website <u>www.ETI-Ministries.org</u>